



#### Senate Bill 228 – Wildlife Corridors Act

Directed NMDOT and New Mexico Department of Game and Fish (NMDGF) to develop a Statewide Wildlife Corridors Action Plan

#### How did this pass?

- "The Wildlife Corridors Action Plan or provisions of the Wildlife Corridors Act do not apply to private property or private property owners, unless private property owners choose to participate voluntarily."
- No Funding
  - NMDOT made commitment to fund development of Wildlife Corridors Action Plan







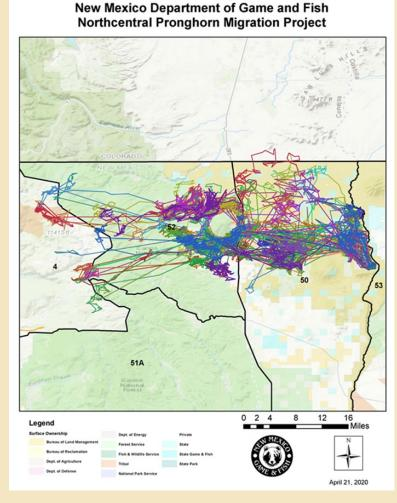


New Mexico Department of Transportation and New Mexico Department of Game & Fish

#### Wildlife Corridors Action Plan Components

Wildlife-Vehicle Collisions Wildlife Corridors





# Prioritization of Wildlife-Vehicle Collision (WVC) Hotspots

#### Factors:

- WVCs/mile/year
- % of Total Crashes Involving Wildlife
- Property Damage Only vs Injury Crashes
- Vulnerable Species
- Landownership (Public vs Private)
- Public/NGO/Agency Support

The Top 5
WildlifeVehicle
Collision
Hotspots
North of Cuba

64 64 Farmington Rio Arriba 550 [84] 25 San Juan Wagon Mound Cuba Los Alamos Los Alamos McKinley -25 Santa Fe Gallup Glorleta Pass Glorieta San Miguel 40 Albuquerque 40 Curry Valencia Cibola Socorro [60] Catron 54 De Baca 60 380 70 Ruidoso Roswell 380 180 285 70 Carlsbad 54 Cruces Lea El Paso US 70/NM 48 Ruidoso Explanation Top 5 vehicle collision hotspot NMDOT WILDLIFE CORRIDORS ACTION PLAN **Top 5 Wildlife Vehicle Collision Hotspots** recommended for mitigation

US 180/NM 90 Silver City

US 70 Bent

## Identification and Prioritization of Wildlife Corridors

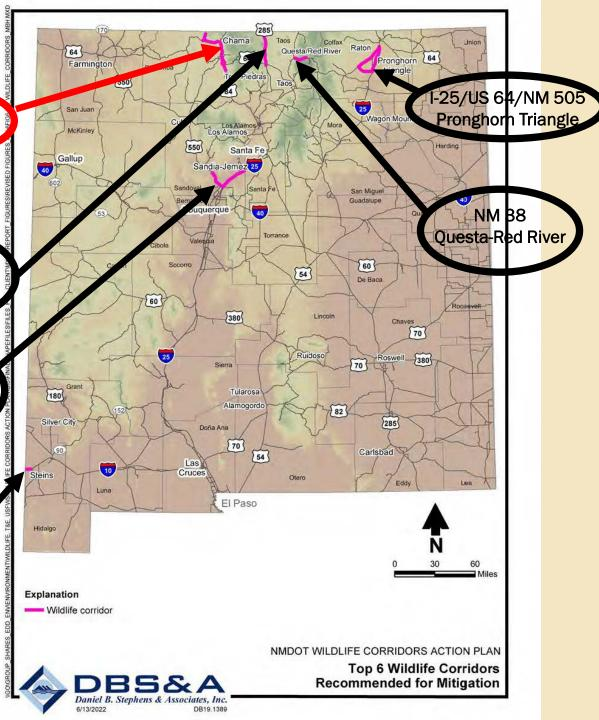
- Modeling Wildlife Movements
  - Habitat Suitability
  - Resistance Layers
- Validation/Calibration of Modeling Results
  - GPS/Radio Collar Data
  - Reported Crash Data
- Additional Validation/Calibration
  - Past Modeling Studies
  - Input from Public Agencies, Non-Gov't Organizations, Tribes, and General Public

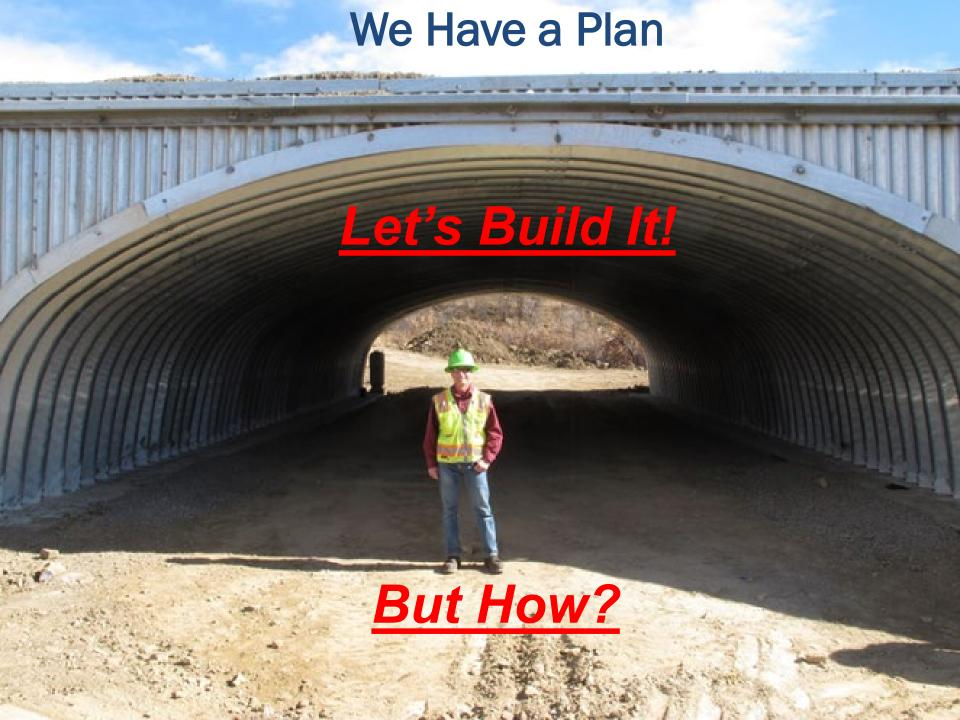
# The Top 6 Wildlife US 64/84 Chama Corridors

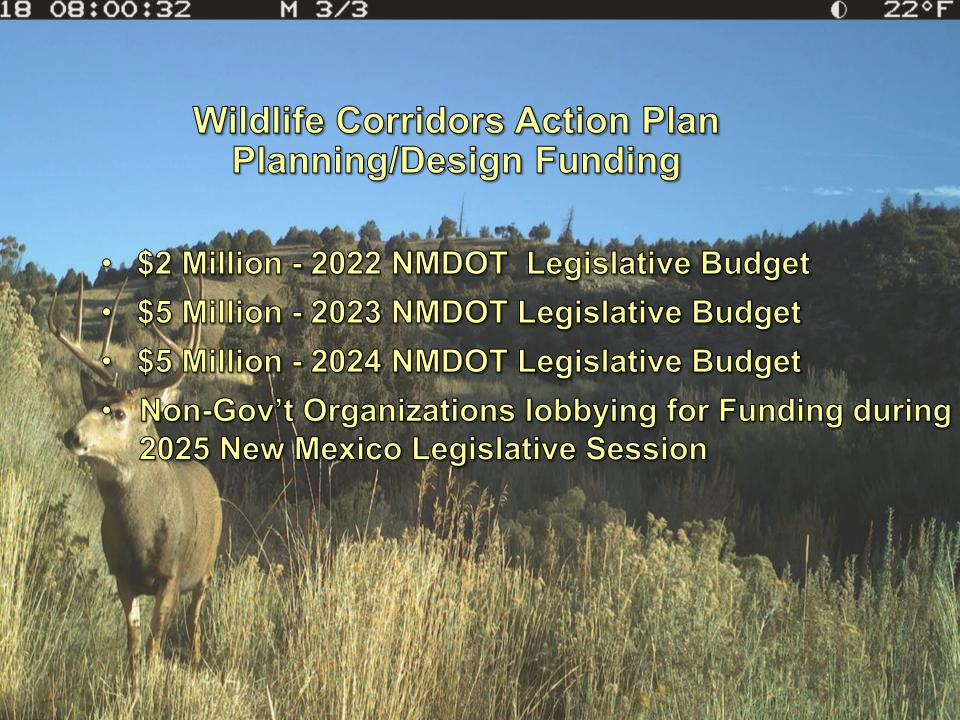
US 285 Rio Grande Del Norte

I-25/US 550 Sandia-Jemez Mountains

I-10 Peloncillo Mountains











## US-550 MP 64.93 TO MP 80.64 WILDLIFE VEHICLE COLLISON (WVC) MITIGATION SCOPING REPORT

Prepared For: NMDOT; Central Region Design

Sandoval County, New Mexico

Prepared By: Horrocks

6001 Indian School Road NE, Suite 250

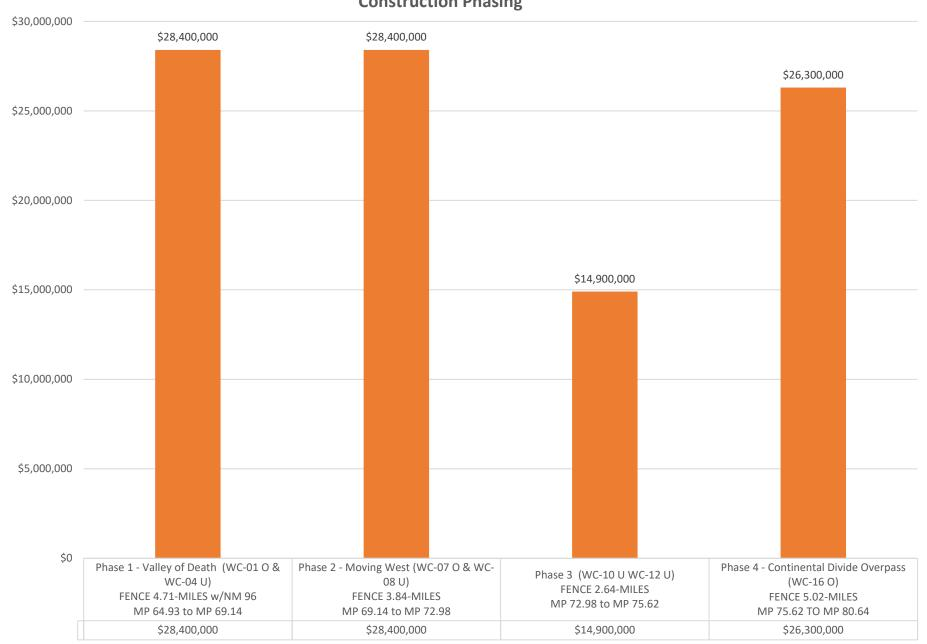
Albuquerque, New Mexico

Date: July 2023

#### US 550 Wildlife-Vehicle Collision Project Area

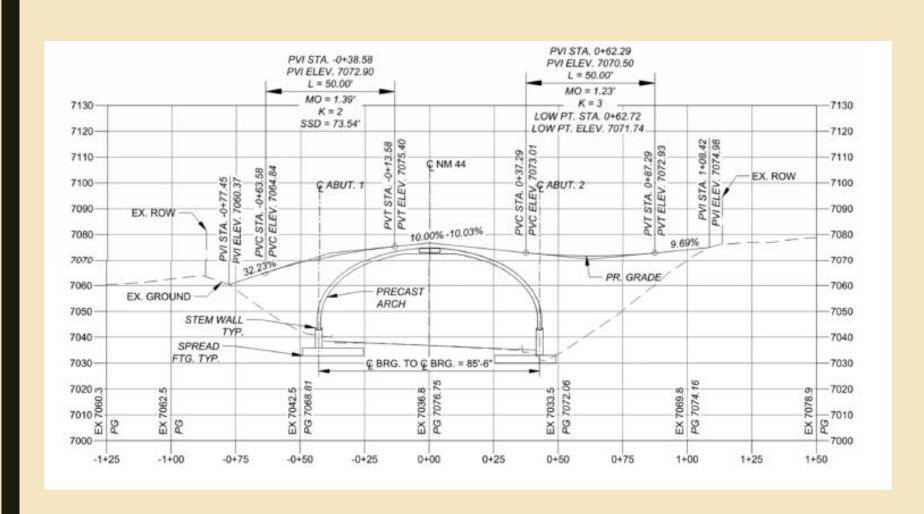


#### US 550 WVC Mitigation Construction Phasing

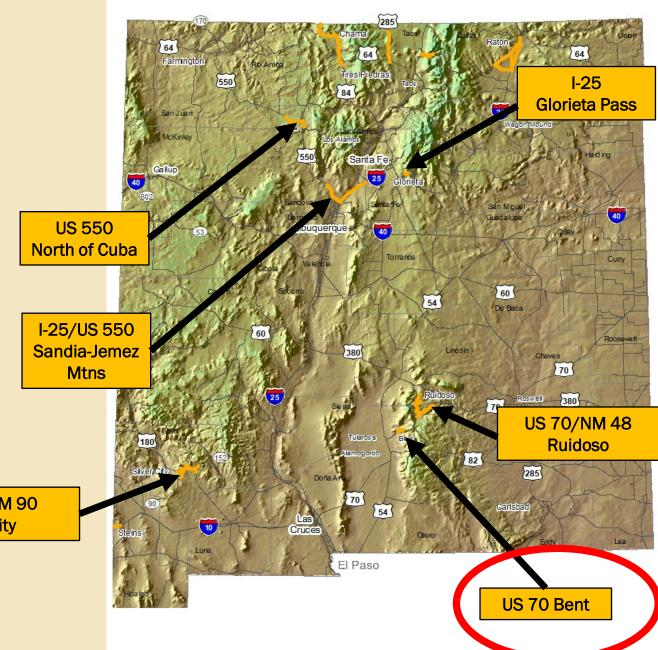




#### **US 550 Wildlife Crossing Project**



#### Priority Project Areas

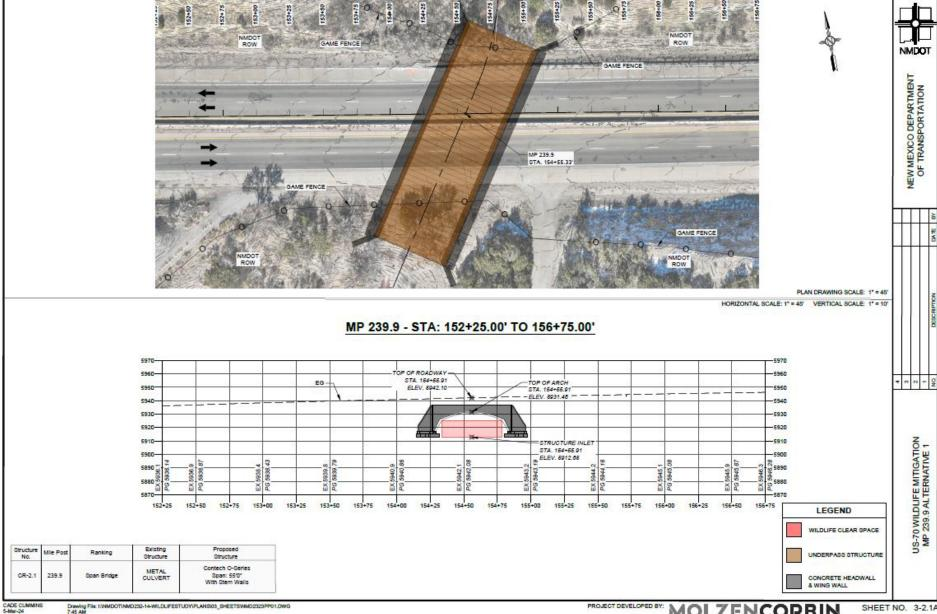


US 180/NM 90 Silver City

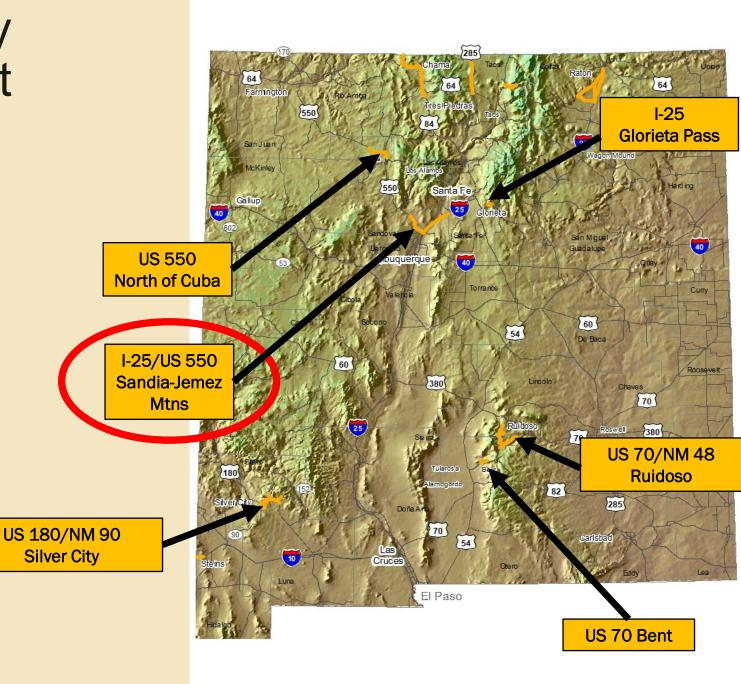
#### US 70 Bent Project Area







#### Priority Project Areas



### Wildlife Corridors Action Plan Construction Funding

- Wildlife Crossings Pilot Program
  - Very Competitive Grant
  - Future?
- Highway Safety Improvement Program (HSIP)
  - Competitive Grant (Internal)
  - Relatively low funding available
- Incorporate Wildlife Crossings into Major Roadway Reconstruction Projects

### Wildlife Corridors Action Plan Construction Funding

- Rebuilding American Infrastructure with Sustainability and Equity (RAISE) Grant
  - Very large dollar projects involving major infrastructure replacements – not just crossings
- PROTECT Grant
  - Improve Transportation Infrastructure Resiliency
  - May co-benefit aquatic and terrestrial connectivity

